Amity University Rajasthan

Amity Business School

Environmental Studies

Submitted By: Nasir Uddin

Aquatic Ecosystems

- Freshwater
 - -Ponds & Lakes
 - –Streams & Rivers
 - -Wetlands

- Marine
 - Oceans
 - —Coral Reefs
 - -Estuaries

Freshwater

- Freshwater is defined as having a low salt concentration—usually less than 1%
- Plants and animals in freshwater regions are adjusted to the low salt content and would not be able to survive in areas of high salt concentration (i.e, ocean)

Freshwater Ecosystems

- Usually 0.005% salt
 - Some exceptions:
 - Great Salt Lakes 5-27% salt
 - Dead Sea- 30% salt
- Moving water- high elevations; cold; high O₂; trout; streamlined plants
- Standing water- lower elevations; warmer; less O₂; bass, amphibians; cattails, rushes





Freshwater

- Ponds & Lakes
- Streams & Rivers
- Wetlands

Lakes and Ponds

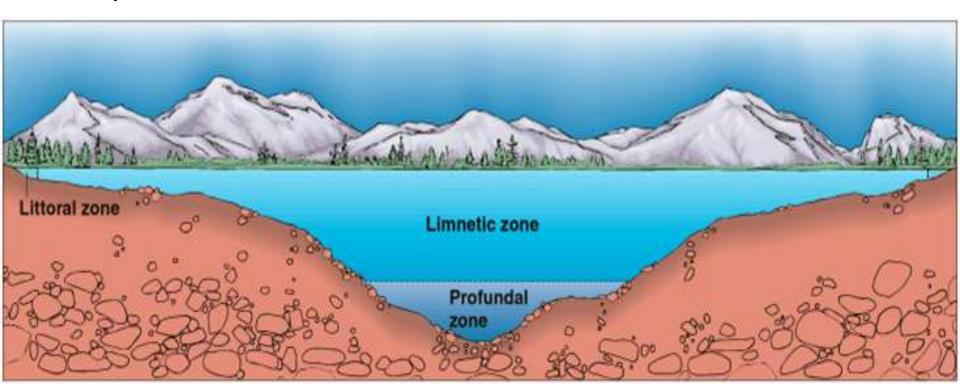
- @range in size from just a few square meters to thousands of square kilometers
- ponds may be seasonal, lasting just a couple of months (such as sessile pools)
- @lakes may exist for hundreds of years or more
- may have limited species diversity since they are often isolated from one another and from other water sources like rivers and oceans

Lakes and Ponds

- The food webs in lakes and ponds often are based on a combination of plankton and attached algae and plants.
- Plankton is a general term that includes both phytoplankton and zooplankton.
- Water flows in and out of lakes and ponds and circulates between the surface and the benthos, distributing heat, oxygen, and nutrients.

Ponds and Lakes

- @ divided into three different "zones" determined by depth and distance from the shoreline
 - littoral zone
 - limnetic zone
 - profundal zone



Littoral Zone

- warmest since it is shallow and can absorb more of the Sun's heat
- sustains a fairly diverse community, which can include several species of algae (like diatoms), rooted and floating aquatic plants, grazing snails, clams, insects, crustaceans, fishes, and amphibians
- the egg and larvae stages of some insects are found in this zone
- vegetation and animals living in the littoral zone are food for other creatures such as turtles, snakes, and ducks

Limnetic Zone

- @near-surface open water surrounded by the littoral zone
- @well-lighted (like the littoral zone) and is dominated by plankton, both phytoplankton and zooplankton
- plankton are small organisms that play a crucial role in the food chain – most life would not be possible without them
- variety of freshwater fish also occupy this zone

Profundal Zone

- Plankton have short life spans—when they die, they fall into the deep-water part of the lake/pond
- @much colder and denser than the other two
- @little light penetrates all the way through the limnetic zone into the profundal zone
- @animals are decomposers

Streams & Rivers

- bodies of flowing water moving in one direction
- found everywhere—they get their start at headwaters, which may be springs, snowmelt or even lakes
- travel all the way to their mouths, usually another water channel or the ocean
- characteristics change during the journey from the source to the mouth
- temperature is cooler at the source than it is at the mouth

Streams & Rivers

- water is also clearer, has higher oxygen levels, and freshwater fish such as trout and heterotrophs can be found there.
- Towards the middle part of the stream/river, the width increases, as does species diversity numerous aquatic green plants and algae can be found

Streams & Rivers

- toward the mouth the water becomes murky from all the sediments that it has picked up upstream
- decreasing the amount of light that can penetrate through the water
- less light
 - less diversity of flora
 - lower oxygen levels
 - fish that require less oxygen, such as catfish and carp, can be found

Wetlands

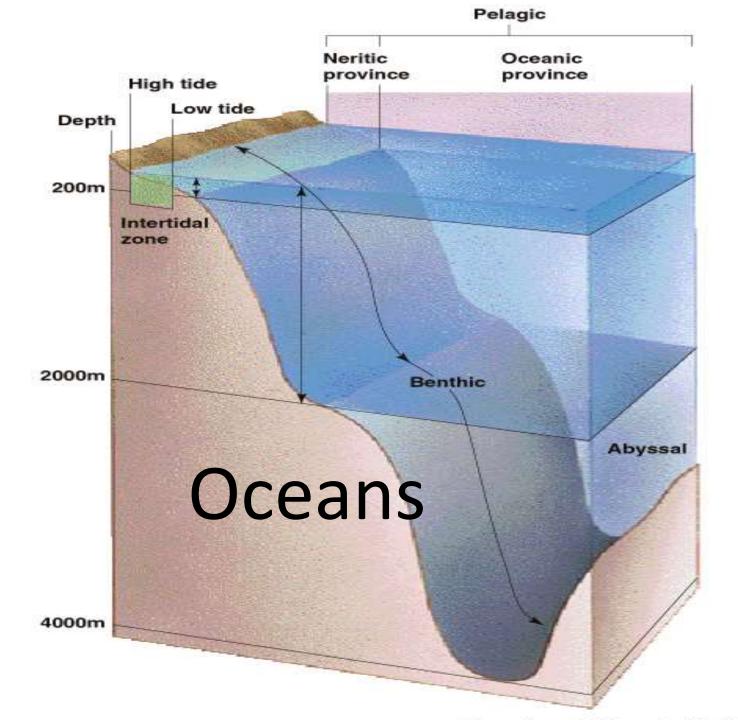
- Wetlands are areas of standing water that support aquatic plants
 - Marshes, swamps, and bogs are all considered wetlands
 - highest species diversity of all ecosystems
 - many species of amphibians, reptiles, birds (such as ducks and waders), and furbearers can be found in the wetlands
 - not considered freshwater ecosystems as there are some, such as salt marshes, that have high salt concentrations these support different species of animals, such as shrimp, shellfish, and various grasses

Marine

- cover about three-fourths of the Earth's surface and include oceans, coral reefs, and estuaries
- algae supply much of the world's oxygen supply and take in a huge amount of atmospheric carbon dioxide
- evaporation of the seawater provides rainwater for the land

Marine Ecosystem

- Oceans
- largest of all the ecosystems
- dominate the Earth's surface
- separate zones
 - Intertidal
 - Pelagic
 - Abyssal
 - Benthic
- great diversity of species
- richest diversity of species even though it contains fewer species than there are on land



Intertidal Zone

- where the ocean meets the land
 - sometimes submerged and at other times exposed
 - waves and tides come in and out
- communities are constantly changing
- rocky stones

Intertidal Zone

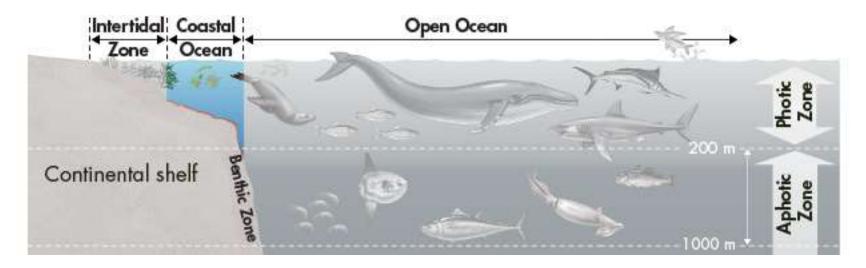
- rocky coasts
- stratified vertically
 - Where only highest tides reach
 - a few species of algae and mollusks
- submerged during high tide
 - more diverse array of algae and small animals, such as herbivorous snails, crabs, sea stars, and small fishes
- bottom of the intertidal zone
 - only exposed during the lowest tides, many invertebrates, fishes, and seaweed can be found

Intertidal Zone

- sandier shores
 - not as stratified
 - waves keep mud and sand constantly moving
 - very few algae and plants can establish themselves—the fauna include worms, clams, predatory crustaceans, crabs, and shorebirds.

Coastal Ocean

 Water in the coastal ocean is brightly lit, and is often supplied with nutrients by freshwater runoff from land. As a result, coastal oceans tend to be highly productive.



Pelagic – Open Ocean

- waters further from the land, basically the open ocean
- generally cold though it is hard to give a general temperature range since, just like ponds and lakes, there is thermal stratification with a constant mixing of warm and cold ocean currents

Marine Ecosystems

SHORELINES

- <u>Rocky coasts-</u> great density & diversity attached to solid rock surface
- Sandy beaches- burrowing animals
- Threats- due to hotels, restaurants, homes on beach, more plant life destroyed, destabilizing soil, susceptible to wind & water erosion
- Insurance high; danger of hurricanes, erosion
- Build sea walls to protect people but changes & endangers shoreline habitat





Marine Ecosystems

- BARRIER ISLANDS
- Low, narrow offshore islands
- Protect inland shores from storms
- Beauty attracts developersdevelopers destroy land
- New coastal zoning laws protect future development



MARINE ECOSYSTEMS

- CORAL REEFS
- Clear, warm shallow seas
- Made up of accumulated calcareous (made of calcium) skeletons of coral animals
- Formation depends on light penetration.
- Have a symbiotic relationship with algae
- Very diverse, abundant (rainforests of sea)
- Threats- destructive fishing (cyanide & dynamite to stun fish), pet trade; about 3/4ths have been destroyed



Estuaries

- An estuary is a special kind of wetland, formed where a river meets the sea.
- Estuaries contain a mixture of fresh water and salt water, and are affected by the rise and fall of ocean tides.
- Many are shallow, which means that enough sunlight reaches the benthos to power photosynthesis.
- Estuaries serve as spawning and nursery grounds for many ecologically and commercially important fish and shellfish species including bluefish, striped bass, shrimp, and crabs.


What Is a Coral Reef?



- A structure formed by coral polyps, tiny animals that live in colonies.
- Coral polyps form a hard, stony, branching structure made of limestone.

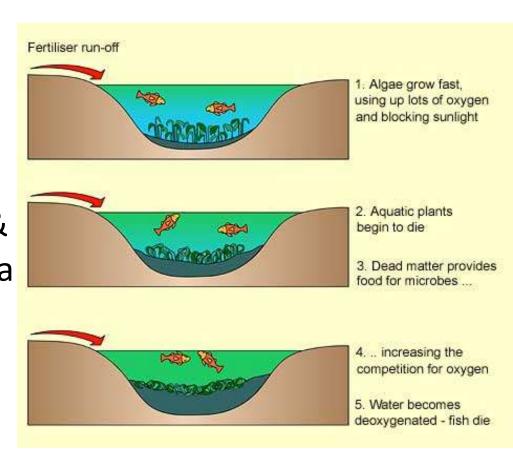
New polyps attach to old coral and gradually build the

reef.



What factors can alter aquatic ecosystems?

- Natural Successionnormal cycle of pond becoming forest
- Artificial Successionhumans add Nitrogen & Phosphorus to water via fertilizer & sewage causing succession to happen faster = EUTROPHICATION



Bibliography

- 1. http://www.ucmp.berkeley.edu/glossary/gloss5/biome/index.html
- 2. http://www.enchantedlearning.com/biomes/marsh/freshwater.shtml
- http://mbgnet.mobot.org/
- 4. http://www.runet.edu/~swoodwar/CLASSES/GEOG235/biomes/intro.htm|
- 5. http://archive.globe.gov/sda-bin/wt/ghp/tg+L(en)+P(seasons/Miniinvestigation)
- 6. http://www.panda.org/about_wwf/where_we_work/ecoregions/global2
 http://www.panda.org/about_wwf/where_we_we_work/ecoregions/global2
 http://www.panda.org/about_wwf/where_we_we_work/ecoregions/global2
- 7. "Coral Reefs." World Book. Chicago: World Book, 1998. Vol. 4, p. 257.
- 8. "Coral Reefs." http://kidscience.about.com/kids/kidscience/cs/coralreefs/